

India Meteorological Department (Ministry of Earth Sciences)

BULLETIN NO. 81 (ARB/01/2023)

TIME OF ISSUE: 1215 HOURS IST DATED: 16.06.2023

FROM: INDIA METEOROLOGICAL DEPARTMENT (FAX NO. 24643965/24699216/24623220)

TO: CONTROL ROOM, NDM, MINISTRY OF HOME AFFAIRS (FAX.NO. 23093750)

CONTROL ROOM NDMA (FAX.NO. 26701729)

CABINET SECRETARIAT (FAX.NO.23012284, 23018638)

PS TO HON'BLE MINISTER FOR S & T AND EARTH SCIENCES (FAX NO.23316745)

SECRETARY, MOES (FAX NO. 24629777)

H.Q. (INTEGRATED DEFENCE STAFF AND CDS) (FAX NO. 23005137/23005147)

DIRECTOR GENERAL, DOORDARSHAN (23385843)

DIRECTOR GENERAL, AIR (23421105, 23421219)

PIB MOES (FAX NO. 23389042)

UNI (FAX NO. 23355841)

D.G. NATIONAL DISASTER RESPONSE FORCE (NDRF) (FAX NO. 26105912, 2436 3260)

DIRECTOR, PUNCTUALITY, INDIAN RAILWAYS (FAX NO. 23388503)

CHIEF SECRETARY, KERALA (FAX NO. 0471-2327176)

ADMINISTRATOR, LAKSHADWEEP ISLANDS (FAX NO. 0413-262184)

CHIEF SECRETARY, TAMILNADU (FAX NO. 044-25672304)

CHIEF SECRETARY, GOA (FAX NO. 0832-2415201)

CHIEF SECRETARY, KARNATAKA (FAX NO. 080-22258913)

CHIEF SECRETARY, MAHARASHTRA (FAX NO. 022- 22028594)

CHIEF SECRETARY, GUJARAT (FAX NO. 079-23250305)

CHIEF SECRETARY, DAMAN & DIU (FAX NO. 0260-2230775)

CHIEF SECRETARY, DADRA & NAGAR HAVELI (FAX NO. 0260-2645466)

Sub: Cyclonic Storm "Biparjoy" (pronounced as "Biporjoy") over Saurashtra & Kutch

The Severe Cyclonic Storm "Biparjoy" (pronounced as "Biporjoy") over Saurashtra & Kutch moved east-northeastwards with a speed of 10 kmph during past 6-hours, weakened into a cyclonic storm and lay centered at 0830 hours IST of today, the 16th June, 2023 over the same region near latitude 23.4°N and longitude 69.5°E, about 30 km west-northwest of Bhuj.

It is very likely to move nearly east-northeastwards and weaken further into a deep depression over Saurashtra & Kutch around evening of today, the 16th June.

Forecast track and intensity are given below:

i orodast track and interiorly are given below.					
Date/Time(IST)	Position (Lat. ⁰ N/ long. ⁰ E)	Maximum sustained surface wind speed (Kmph)	Category of cyclonic disturbance		
16.06.23/0830	23.4/69.5	80-90 Gusting To 100	Cyclonic Storm		
16.06.23/1130	23.5/69.6	65-75 Gusting To 85	Cyclonic Storm		
16.06.23/1730	23.7/70.6	50-60 Gusting To 70	Deep Depression		
16.06.23/2330	24.1/71.5	40-50 Gusting To 60	Depression		

Warnings:

(i) Heavy Rainfall warning:

• Light to moderate rainfall at most places with heavy to very heavy rainfall at a few places and extremely heavy rainfall at isolated places is very likely over Saurashtra & Kutch, isolated heavy to extremely heavy rainfall is likely over north Gujarat region and south Rajasthan on 16th and over south Rajasthan & adjoining north Gujarat region on 17th June.

(ii) Wind warning:

Northeast Arabian Sea: Gale wind speed reaching 55-65 kmph gusting to 75 kmph is prevailing and likely to become squally wind speed reaching 40-50 kmph gusting to 60 kmph by 16th June afternoon.

Adjoining areas of Eastcentral Arabian Sea: Squally wind speed reaching 40-50 kmph gusting to 60 kmph is likely to prevail till afternoon of 16th June.

Wind warning along & off Saurashtra & Kutch coasts and Gulf of Kutch:

- Gale wind speed reaching 75-85 kmph gusting to 95 kmph is likely to prevail over Kachchh, Gulf of Kutch and adjoining areas; 60-70 kmph gusting to 80 kmph is likely to prevail over northern districts of Saurashtra and 50-60 kmph gusting to 70 kmph over southern districts of Saurashtra during next six hours. It is likely to become squally wind speed reaching 50-60 kmph gusting to 70 kmph from 16th June evening till midnight over the above regions.
- Squally wind speed reaching 45-55 kmph gusting to 65 kmph is prevailing along & off remaining districts of Saurashtra coast and likely to become 35-45 kmph gusting to 55 kmph by 16th June evening.

Wind Warning for South Rajasthan

• Squally wind speed reaching 40-50 kmph gusting to 60 kmph is likely over South Rajasthan during 16th afternoon and becoming 50-60 kmph gusting to 70 kmph during evening to night. It would decrease thereafter becoming 35-45 kmph gusting to 55 kmph on 17th June.

(iii) Sea condition

high to very rough sea condition is prevailing over northeast Arabian Sea and it is likely to become rough by 16th June evening and improve thereafter.

Along & off Saurashtra& Kutch coasts:

High to very rough Sea condition is prevailing over the region. It is likely to become rough by 16th June evening and improve thereafter.

(iv) Damage expected over Kachchh and North Saurashtra districts during next 3 hours:

- > Damage to thatched huts.
- Minor damage to power and communication lines due to breaking of branches.
- Major damage to Kutcha and minor damage to Pucca roads.
- Some damage to paddy crops, banana, papaya trees and orchards.

(v) Fishermen Warning & Action Suggested (Kachchh, Devbhumi Dwarka, Porbandar, Jamnagar, Rajkot, Junagarh and Morbi districts) and for Offshore & Onshore Industries till 16th June afternoon: (Graphics Attached)

- > Total suspension of fishing operations over northeast and adjoining eastcentral Arabian Sea.
- > Judicious regulation of offshore and onshore activities.
- Ports along the west coast of India may take necessary precautions.

- Naval base operations may maintain necessary precautions.
- Movement in motor boats unsafe.
- ➤ Judicious regulation of rail and road traffic.
- ➤ Tourism activities may be regulated over these areas.
- ➤ People in affected areas to remain indoors.

The system is under continuous surveillance and the next message will be issued at 1430 hours IST of today, the 16^{th} June, 2023.

(M. Sharma) Scientist D, Cyclone Warning Division, New Delhi

Copy to: ACWC Kolkata/ ACWC Chennai/ CWC Bhubaneswar/CWC Visakhapatnam/CWC Ahmedabad/ MO Port Blair/MC Raipur/MC Bhopal/MC Hyderabad/RMC Nagpur LEGEND: **Heavy Rainfall**: 64.5 to 115.5mm, **Very Heavy Rainfall**: 115.6 to 204.4mm **Most Places**: more than 76% of total stations, **Isolated Places**: Less than 25% of total



OBSERVED AND FORECAST TRACK ALONGWITH CONE OF UNCERTAINITY OF CYCLONIC STORM "BIPARJOY" OVER SAURASHTRA & KUTCH BASED ON 0300 UTC (0830 IST) OF 16TH JUNE 2023.



DATE/TIME IN UTC IST=UTC + 0530

L: LOW PRESSURE AREA

WML: WELL MARKED LOW PRESSURE AREA

D: DEPRESSION (17-27 KT)


DD: DEEP DEPRESSION (28-33 KT) CS: CYCLONIC STORM (34-47 KT)

SCS: SEVERE CYCLONIC STORM (48-63KT)

VSCS: VERY SEVERE CYCLONIC STORM (64-89 KT)

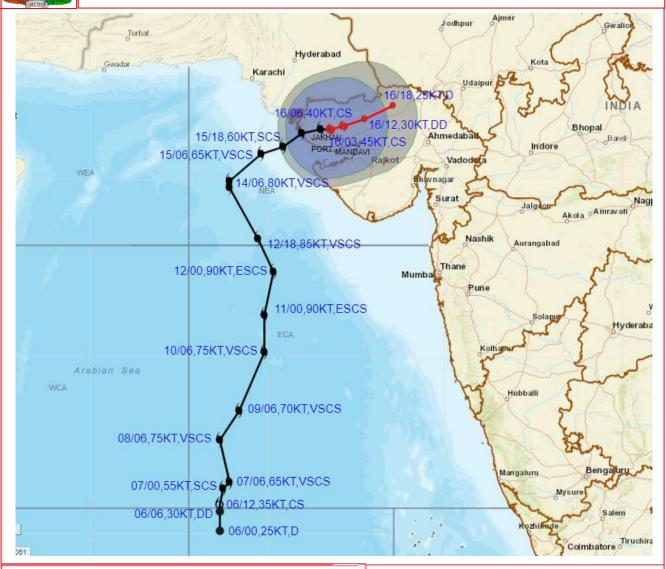
ESCS: EXTREMELY SEVERE CYCLONIC STORM (90-119 KT)

SuCS: SUPER CYCLONIC STORM € 120 KT)





OBSERVED AND FORECAST TRACK ALONGWITH QUADRANT WIND DISTRIBUTION OF CYCLONIC STORM "BIPARJOY" OVER SAURASHTRA & KUTCH BASED ON 0300 UTC (0830 IST) OF 16TH JUNE 2023.



DATE/TIME IN UTC IST=UTC + 0530 L: LOW PRESSURE AREA

WML: WELL MARKED LOW PRESSURE AREA

D: DEPRESSION (17-27 KT) DD: DEEP DEPRESSION (28-33 KT) CS: CYCLONIC STORM (34-47 KT)

SCS: SEVERE CYCLONIC STORM (48-63KT)
VSCS: VERY SEVERE CYCLONIC STORM (64-89 KT)
ESCS: EXTREMELY SEVERE CYCLONIC STORM (90-119 KT)

SuCS: SUPER CYCLONIC STORM № 120 KT)

LESS THAN 34 KT

34.47 KT ≥ 48 KT

OBSERVED TRACK
FORECAST TRACK
CONE OF UNCERTAINTY

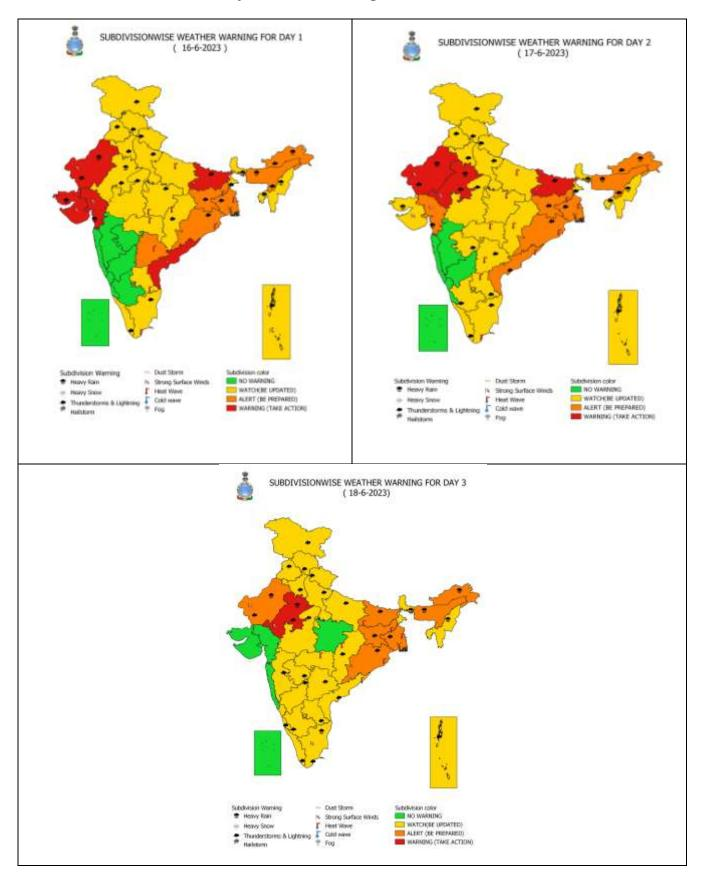
AREA OF MAXIMUM SUSTAINED WIND SPEED:

28.33 KT (52.61 KMPH) 34.49 KT (62.91 KMPH) 50.63 KT (92.117 KMPH) ≥ 64 KT (≥118 KMPH)

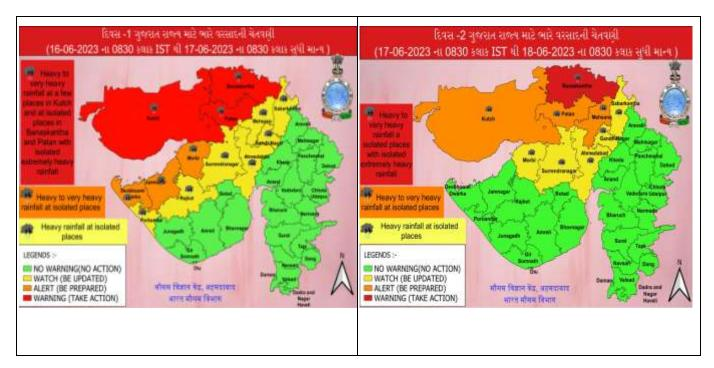
	MPACT	OVER	THE	SEA
--	-------	------	-----	-----

MSW (knot/kmph)	Impact	Action
28-33 (52-61)	Very rough seas	Total suspension of fishing operations
34-49 (62-91)	High to very high seas	Total suspension of fishing operations
50-63 (92-117)	Very high seas	Total suspension of fishing operations
≥ 64 (≥118)	Phenomenal	Total suspension of fishing operations

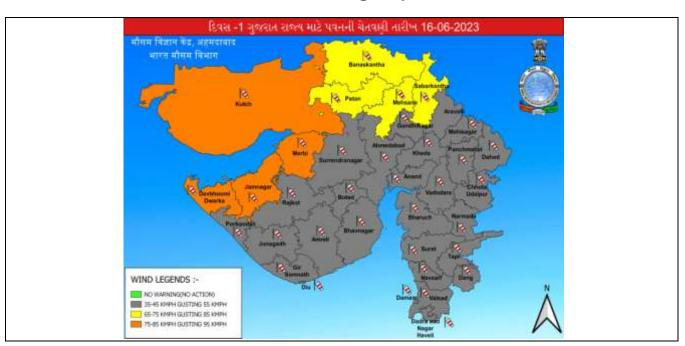
All India Heavy Rainfall Warning for 16th to 18th June 2023



District-wise Heavy Rainfall Warning Maps for 16th to 17th June



District-wise Wind Warning Maps for 16th June



<u>District-wise Heavy Rainfall Warning Maps for 16th, 17th and 18th June for Rajasthan</u>

